

April 26, 2017 AGENDA ITEM #8

Exercise the option of the Mobility Authority under state law to develop, finance, construct, and operate the 183 North Project as a toll project

Strategic Plan Relevance: Regional Mobility

Department: Law

Contact: Geoff Petrov, General Counsel

Associated Costs: N/A

Funding Source: N/A

Action Requested: Consider and act on draft resolution

Summary:

State law provides that the Mobility Authority, as a "local tolling entity," has the first option to develop, finance, construct, and operate any new toll project located in Travis and Williamson Counties. This option is commonly referred to as "primacy." The draft resolution exercises the Mobility Authority's option to develop the 183 North Project, and directs the Executive Director to communicate that action to the Texas Department of Transportation.

Backup Provided: Draft Resolution

183 North Project Location Map

GENERAL MEETING OF THE BOARD OF DIRECTORS OF THE CENTRAL TEXAS REGIONAL MOBILITY AUTHORITY

RESOLUTION NO. 17-0XX

EXERCISING THE OPTION OF THE MOBILITY AUTHORITY UNDER STATE LAW TO DEVELOP, FINANCE, CONSTRUCT, AND OPERATE THE 183 NORTH PROJECT

WHEREAS, under Section 373.052, Transportation Code, the Central Texas Regional Mobility Authority ("Mobility Authority") has the first option to develop, finance, construct, and operate any new toll project located in the territory of the Mobility Authority, including Travis County and Williamson County; and

WHEREAS, the Mobility Authority intends to develop, finance, construct, and operate an approximately 8.0 mile section of managed lanes on U.S. 183 between SH 45 North and MoPac in order to improve mobility, as depicted in Exhibit A; and

WHEREAS, the Mobility Authority supports the goal of improving mobility in the Central Texas region though development the 183 North Project; and

WHEREAS, the Executive Director recommends the Mobility Authority exercise its option under Section 373.052, Transportation Code, to develop, finance, construct, and operate 183 North Project.

NOW THEREFORE, BE IT RESOLVED, that the Board of Directors, as provided by the process and procedures of Chapter 373, Transportation Code, hereby exercises its option as a local toll project entity to develop, finance, construct, and operate the 183 North Project; and

BE IT FURTHER RESOLVED, that the Executive Director is directed to communicate in writing the Mobility Authority's exercise of this option to the Texas Department of Transportation.

Adopted by the Board of Directors of the Central Texas Regional Mobility Authority on the 26th day of April 2017.

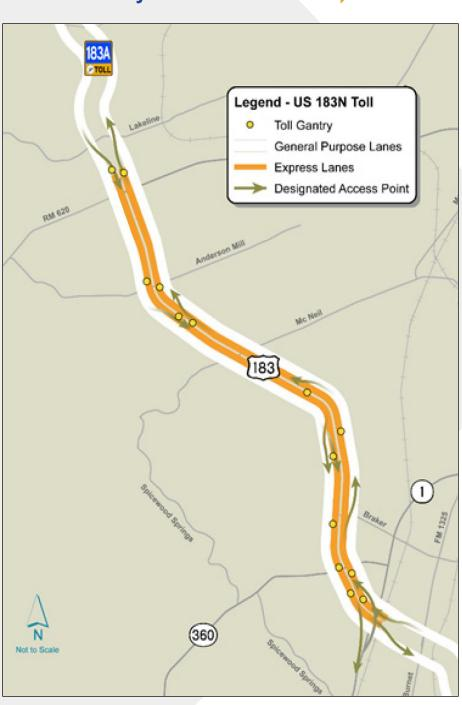
Submitted and reviewed by:	Approved:
Geoffrey Petrov, General Counsel	Ray A. Wilkerson Chairman, Board of Directors

Exhibit A



183 North Project

PROJECT LOCATION MAP

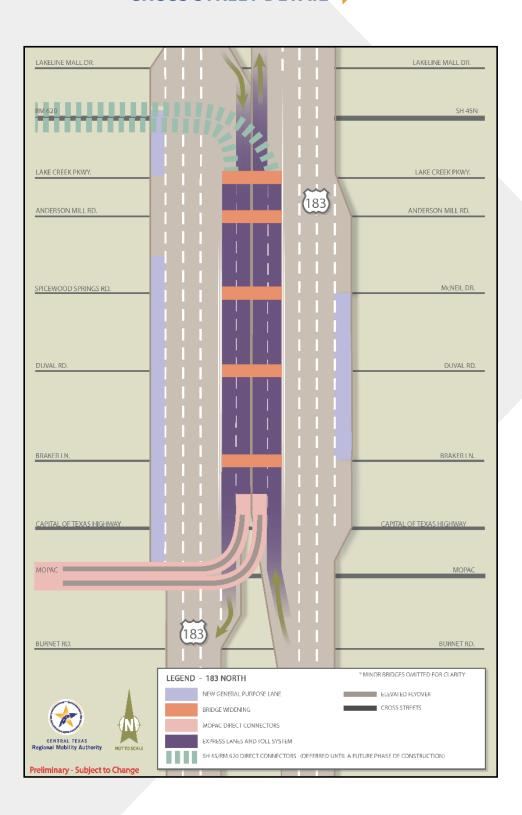




183 NORTH

183 North Project

CROSS STREET DETAIL





PROJECT PROGRESS REPORT

In Development

IB3 NORTH

The proposed project would include two express lanes in each direction and an additional (fourth) general purpose lane. Proposed project includes two shared-use path segments, new sidewalks and cross-street connections for bicycles/pedestrians. Project length is approximately 13-miles, including all transitions.

PROJECT DETAILS



- Project Length: Approximately 13-miles
- Limits: SH 45/RM 620 to State Loop 1 (MoPac); along MoPac from US 183 to RM 2222 (Direct Connector)
- **CTRMA Role:** Preliminary engineering, environmental study, final design, construct, operate and maintain tolled express lanes and connections
- Jurisdiction: Williamson County, Travis County; City of Austin
- **District(s):** House 48/49/50/136; Senate 5/14
- Delivery Method: TBD; Design-Bid-Build anticipated
- **Contractor: TBD**
- **Designer:** CP&Y (Planning/Preliminary Design)
- Est. Project Cost: \$480-\$500m (excludes financing costs)
- Construction Cost: \$425-\$475m (incl. in Est. Project Cost)
- **Substantial Completion Date: TBD**

ENVIRONMENTAL PROCESS



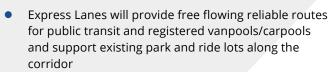
- **Environmental Assessment**
- FONSI issued April 27, 2016
- Public Involvement during NEPA Process
 - Four Technical Working Group (TWG) Meetings
 - Three Open Houses
 - One Public Hearing (Nov. 2015)

FUNDING



- TxDOT/MPO \$7 million
- Remaining financing under study by the **Mobility Authority**

MULTIMODAL IMPROVEMENTS



- Eight-foot wide shared use path to connect Jollyville Road bike lanes to the bike lanes on Pond Springs
- Eight-foot wide shared use path on US 183 northbound frontage road to connect Pond Springs Road to the bike lanes on Lake Creek Parkway
- Sidewalks along US 183 northbound and southbound frontage roads from RM 620/SH 45 to Loop 360 in locations where sidewalks do not currently exist
- East-west cross street connections for bicyclists consisting of five-foot bike lanes in each direction

PROJECT ACTIVITIES THROUGH MARCH

- Project cash flow updates completed
- **O&M** estimates completed
- VE Study finalized with TxDOT
- Design exceptions approved by TxDOT
- Final schematic design completed
- Project Summary with TxDOT term sheet completed.
- Project delivery model options reviewed
- Project schedule for design-build and design-bid-build delivery options finalized
- FAA Application drafted
- Submitted CAMPO plan amendment application

UPCOMING ACTIVITIES



- Project delivery to be selected
- Finalize FAA Application
- Finalize TxDOT term sheet

PROJECT TEAM

